


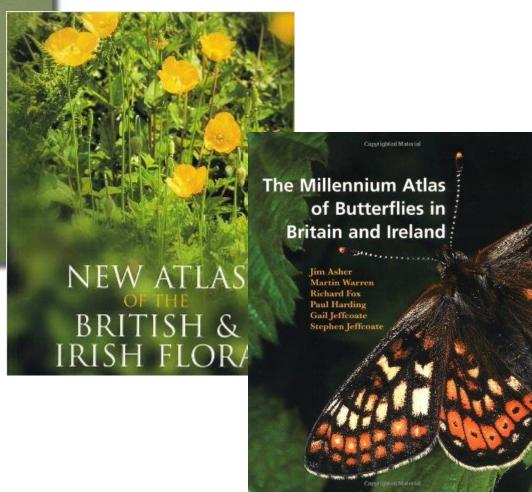
The History of the NBN Gateway

Look back over the last seventeen years

Steve Wilkinson 18 November 2016









YOU ARE NOT LOGGED IN

Species records at 10km or better that fall within or overlap Arthur's Seat Volcano (SSSI)

species records that fall within or overlap Marthur's Seat Volcano recorded at 10km Show me all resolution or better. and before 2007. Show me records recorded after 0 refresh report data Display species using Scientific v names.

Information

This page lists species groups which have species records that fall within or overlap Arthur's Seat Volcano recorded at 10km and based on the datasets you have access to.

Click on a species group to view the species recorded.

- How to interpret data on this page
- Why can't I see all the data?
- XML Web services for this page

Download species data for all aroups

- Species list:
 - MS Excel
 - o XML
- Species records

Species Groups recorded for Arthur's Seat Volcano

acarine (Acari)

alga

amphibian

bird

bony fish (Actinopterygii)

conifer

crustacean

fern

flatworm (Turbellaria)

flowering plant

fungoid

fungus

harvestman (Opiliones)

horsetail

insect - alderfly (Megaloptera)

insect - beetle (Coleoptera)

insect - butterfly

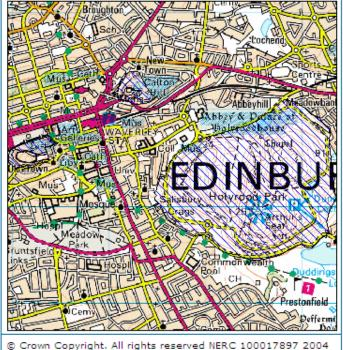
insect - caddis fly (Trichoptera)

insect - cockroach (Dictyoptera)

insect - dragonfly (Odonata)

insect - earwig (Dermaptera)

Map of Arthur's Seat Volcano









Search the NBN Gateway GOI

Home About.

Cuidebooks

Could bings

Name & County

Forums

Help

1998 Concession Property

Welcome to the NBN Gateway

This is the National Biodiversity Network's Cateway. Use it to explore UK biodiversity data, as contributed by participating data providers.



Explore Datasets

Browne Cotasets Browse Dataset Providers



Explore Species

bower Species Browse BAP(2007) Species



Explore Sites:

Drawing Sides Find Site on the Map-

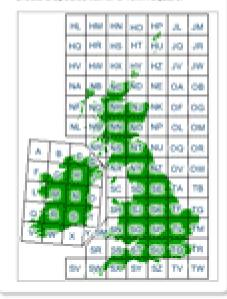
Search for Species or Sites

Type in the name of a species or a wildlife site:

Market Chr.

Search by Location

Create a species list for a 10km square:



Gateway Database Updates

Datasets.

277

Species records. 2012/12/19:

Clatabase last undated 3rd November 2008

New Species Datasets

Countrywide Council for Water. Webb Invertebrate Database (WDI)

Environmental Records Centre for Cormical and the Miles of Soften

Amontoire, species distribution distance from TST4 to 2000 for Commont and the lates of Sollo Reptile species distribution dataset from 1905 to 2000. for Comments.

Herefordshire Biological Records Centre HBRC Herbaria records (trial dataset) HBRC Recording Events (trial dataset)

Hypogean Crystates recording scheme Microgram macro-Crustaces, records

Leicestershire Environmental Resources Centre Leicenteration and Rutland Coleoptera

Scipe national survey of key sites 2000. Twite national sample survey in the UK in 1999.

Strongton Environmental Data Network Shrepahire Asiaphutes 1966-2006

Updated Species Detarests

Countryside Council for Wales Shopping side in Visites

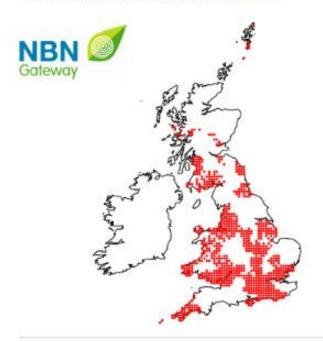
Select Looked Invertebrade Site Register - England

RSPE Reserves breeding bird surveys

House Silvers

National Toyal for Southerd National Trust Properties in Scotland The Snout Hypena proboscidalis: Distribution map

ukmoths



Distribution maps courtesy of NBN Gateway » View Datasets

72.003 BF2477

The Snout Hypena proboscidalis

(Linnaeus, 1758)

Wingspan 25-38 mm.

A common species throughout Britain, this moth can often be found in numbers around dusk, flying over patches of the foodplant, nettle (Urtica dioica).

It is on the wing from June to August, and again later in the autumn, and is a common occurrence at the light-trap.

It occurs on waste ground, gardens, woodland and other places where nettle occurs.

more images





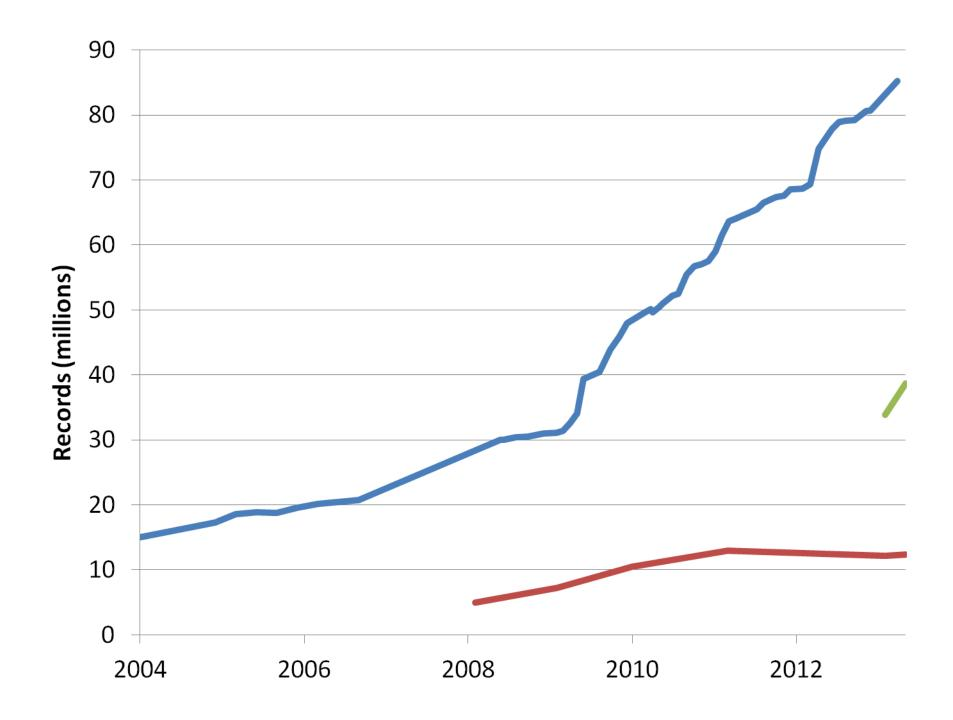














NBN Gateway Home

Browse Datasets

Browse Species

Browse Sites

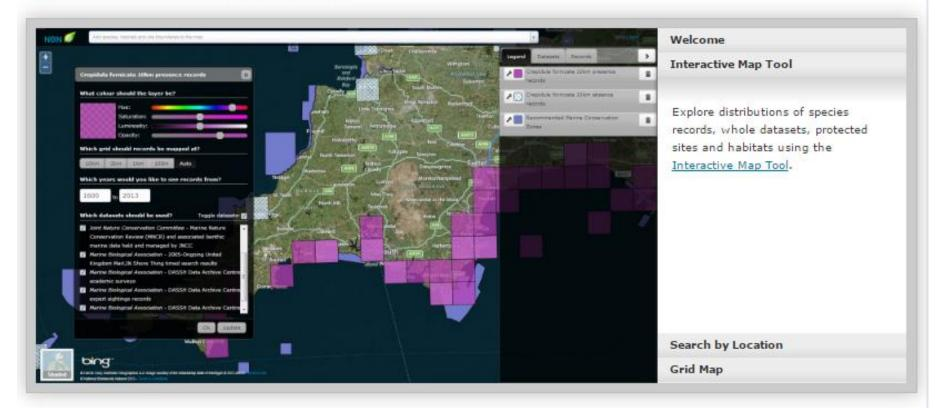
Browse Designations

Documentation

Forum

Welcome to the NBN Gateway

The NBN







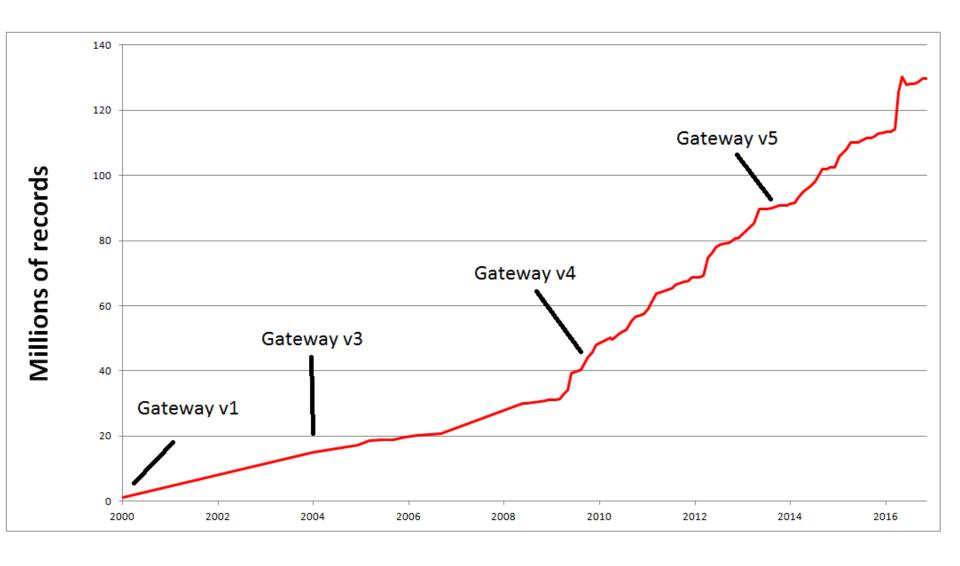


Gateway Statistics

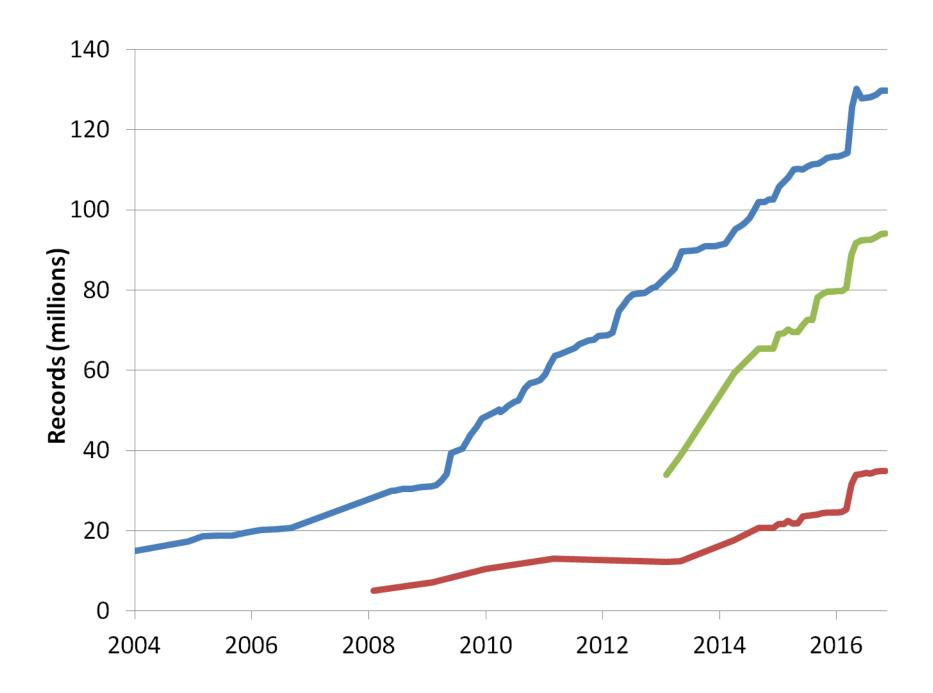
Datasets 953

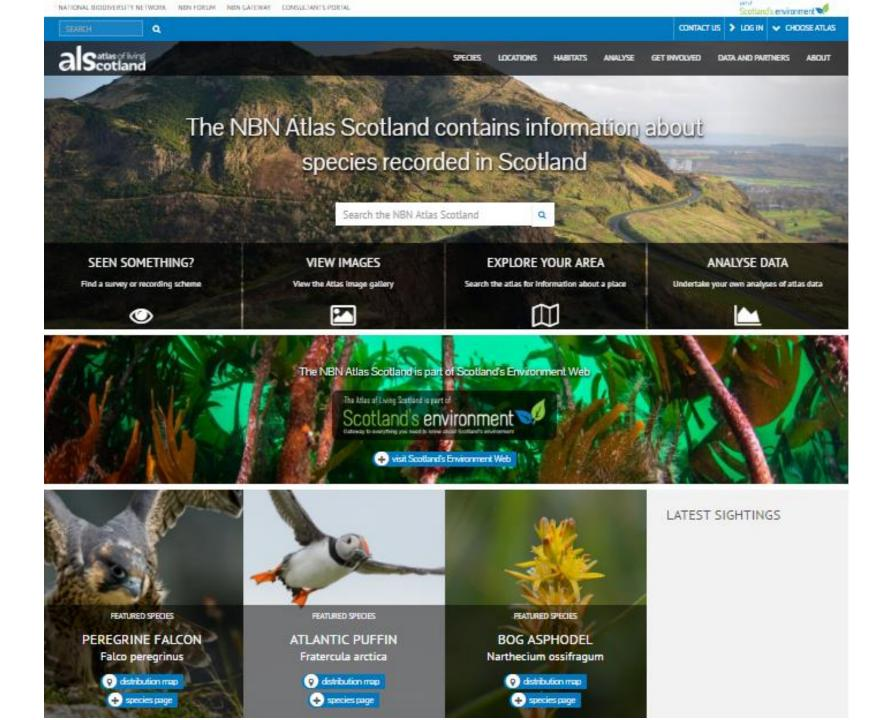
Species records 129,760,713 Updated Dictionary 28th September 2016

Request Better Access











Search the NBN Gateway Go

NBN Gateway Home

The NBN

Browse Datasets

Browse Species

Browse Sites

Browse Designations

Documentation

Forum

Welcome to the NBN Gateway



the National Biodiversity twork's Gateway. Use it to explore UK biodiversity data, as contributed by participating data providers.

Please post your comments and suggestions on the NBN Forum.

Interactive Map Tool

Search by Location

Grid Map

Latest Datasets

Gateway Statistics

Datasets Species records Updated Dictionary 953 129,760,713

28th September 2016

Request Better Access

Somerset Environmental Records Centre Dataset Updated: 31-Oct-2016 Species Recorded in Somerset

